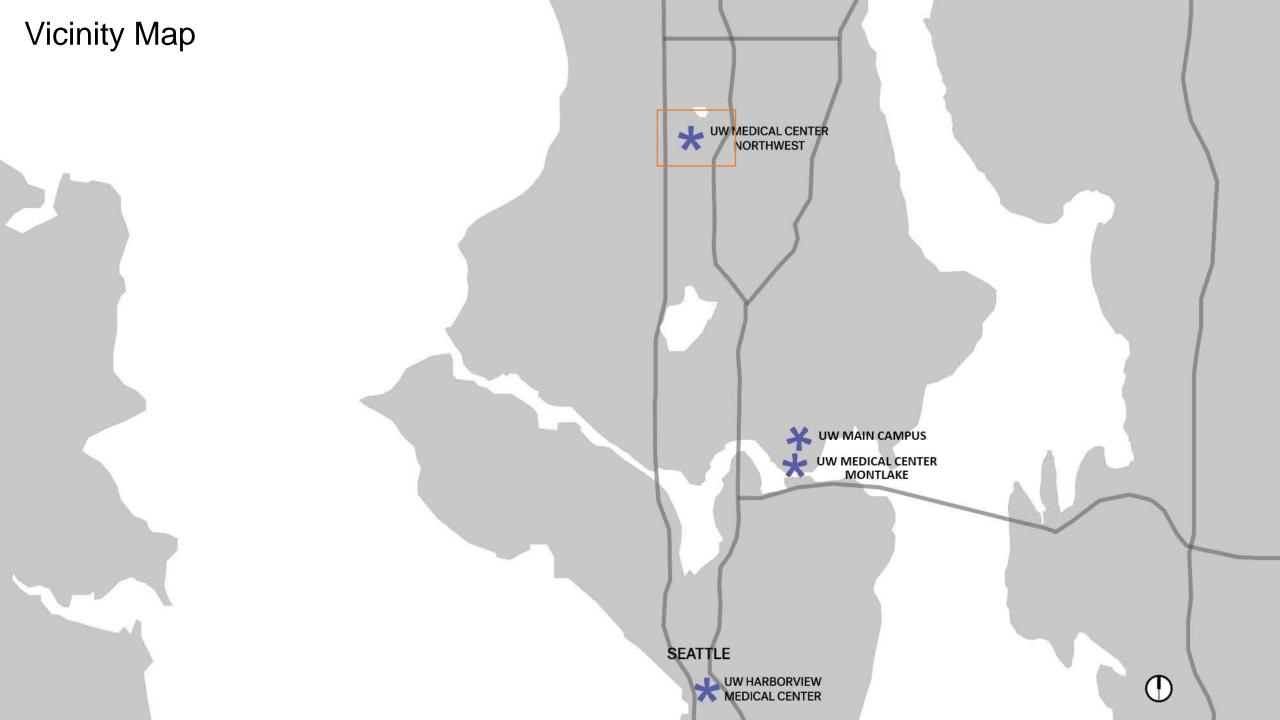
UNIVERSITY OF WASHINGTON BEHAVIORAL HEALTH TEACHING FACILITY

CAMPUS AND SITE ORIENTATION



Campus Site Plan



Design Overview

N 120 th Street

6

5

Project Si

N

Meridian Avenue

(1)

15 th Street

Interstate-5

5

- Main Entry
 Main Hospital
 UWMC NW Campus
 Stendall Place
- 5. Bus Transit Stop
- 6. Bikur Cholim Cemetery
- 7. Residential Neighborhood
- 8. Evergreen Washelli Cemetery

4

Master Plan



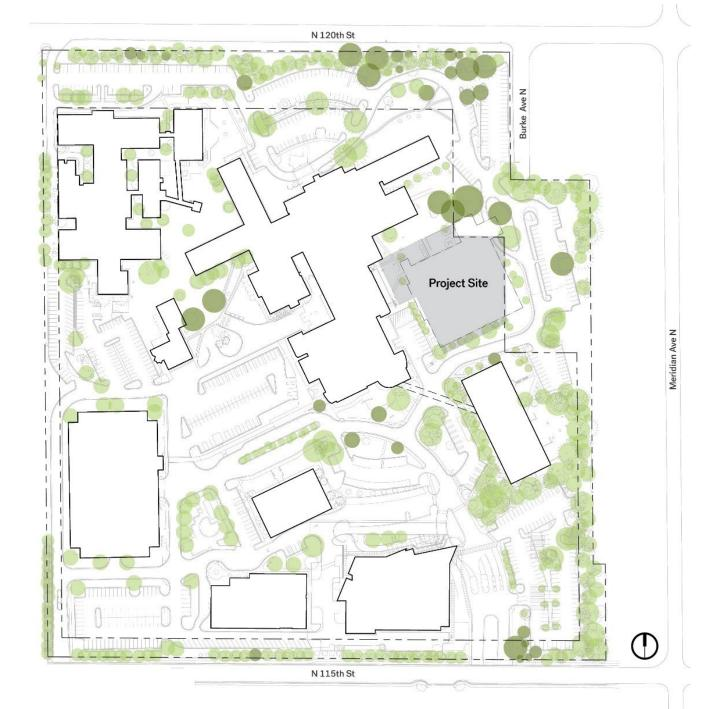
Vehicular Circulation

ED

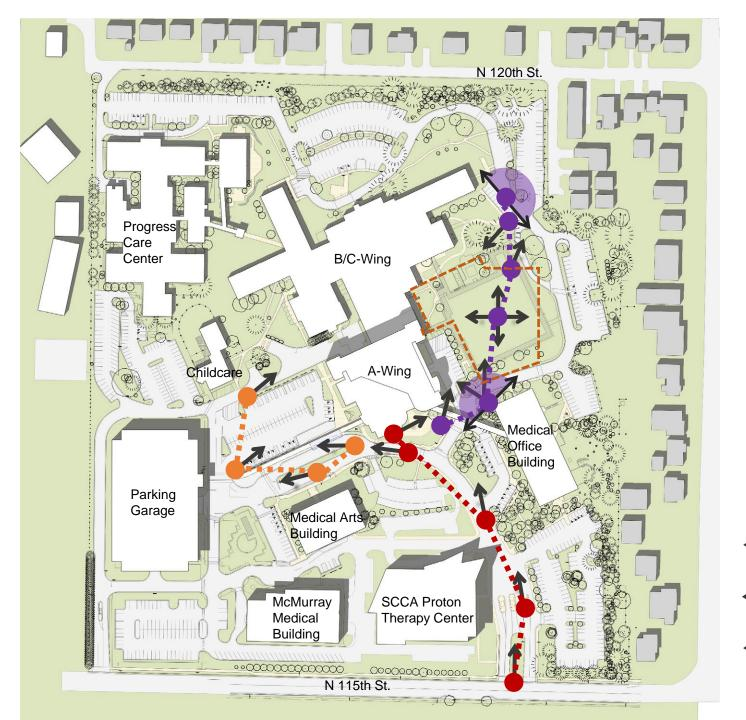


Vegetation

- Preservation of mature trees will be given a high priority, particularly adjacent to residential areas
- Every effort will be made to preserve the exceptional trees on site. Identified on survey and arborist report
- If no exceptional trees are removed, there are significant advantages to the permitting process with SDCI.

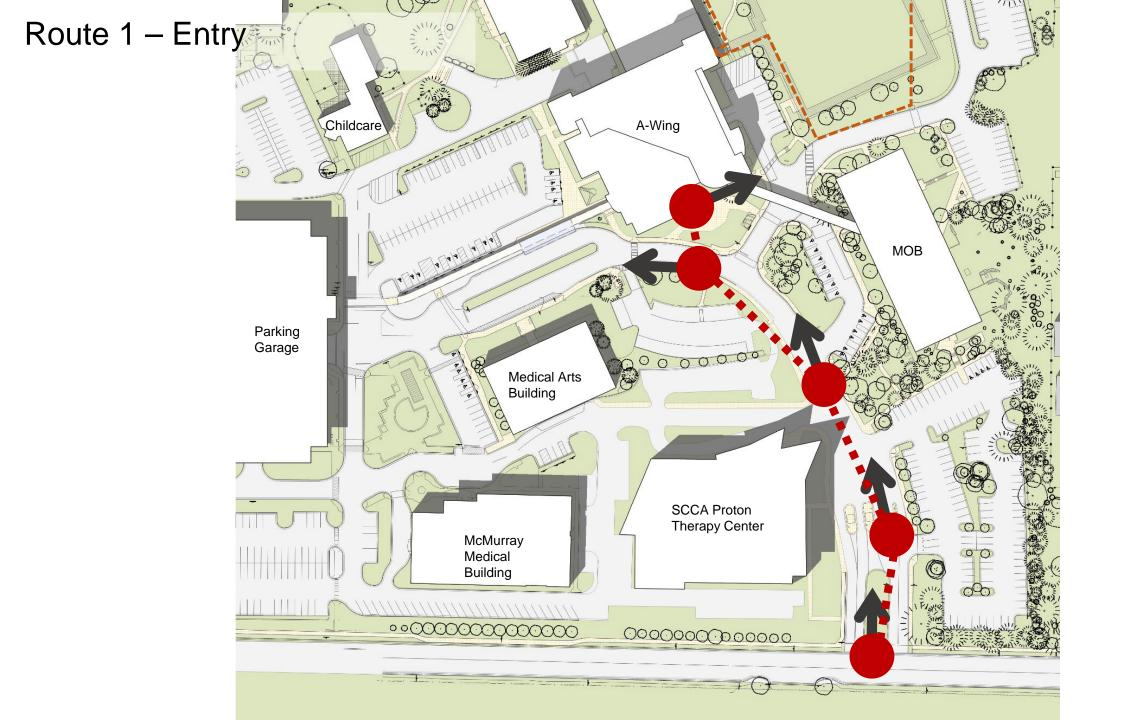


Key Map

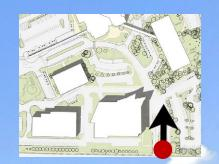




Content Route 3 - Site



Campus Entry





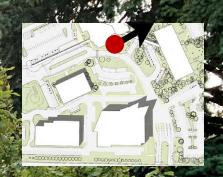




Loop Road Looking West Towards Parking Structure

Ð





ATA











Route 3 – Site





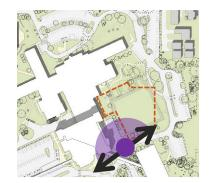




ED Arrival & Loop Road



Panoramic View at the Bridge





Site – Looking East (Potential View from 4th Floor)

Exceptional Tree – Eastern White Pine

Site – Looking North (Potential View from 4th Floor)

Exceptional Tree – Exceptional Tree – Western Red Cedar – Scarlet Oak

LLL I





Site - Looking Northeast

Same and

Exceptional Tree – Western Red Cedar Exceptional Tree – Scarlet Oak

Residential Neighborhood – Northeast of Site



